



Then

- Named after Alice Mary Tomlinson, wife of Reverend Robert Tomlinson
- Four Scandinavian prospectors, Ole Evindsen, Ludwig Eik, Ole Pearson, and E. Carlson discover silver deposits in 1910 up the Kitsault River Valley
- 1917 Dolly Varden Silver Mine starts production
- By 1919, a 23 km long narrow gauge railway was built up the Kitsault Valley by the Dolly Varden Mining Company.
- 1923 -27 the railway was utilized for logging operations
- Approximately 20 million ounces of silver were produced between 1919 and 1959 by a few different owners of the property
- One room Alice Arm school was built in 1922 for up to 60 students
- Mid 1940's the railway was replaced by a road
- The Anyox Smelter processed some of the Dolly Varden Mine Silver
- Had a Post office, hotel, store etc



NOW

- Mineral exploration still occurring up the Kitsault River Valley by Dolly Varden Silver Ltd
- Jeff Wolrige and Anyox Electric have a few water licenses up the valley
- A portion of a dam that provided power in the past still remains at the outlet of Kitsault lake
- The town consists of mainly summer cottages
- Two year round residents






Courtesy of BC Archives collections - Call Number: D-00266 Web: www.bcarchives.gov.bc.ca Email: access@www.bcarchives.gov.bc.ca (C) - Provided for Research Purposes Only - Other Use Requires Permission



Title: "Alice Arm, BC."









Courtesy of BC Archives collections - Call Number: D-01358
Web: www.bcarchives.gov.bc.ca Email: access@www.bcarchives.gov.bc.ca
(C) - Provided for Research Purposes Only - Other Use Requires Permission



Title: Alice Arm























Anyox - Then

- Anyox, an anglicized version of the Nisga'a word Anyoose, meaning "hidden water".
- Brought into production in 1914 by Granby Consolidated Mining, Smelting and Power Co., Ltd.
- Company town single resource
- Anyox good fortune
 - 3 million gold vein
 - Special blue clay
- Eastwood multiple-arched type with a length of 208 m and a maximum height of 42 m - One of the largest in Canada
- Modern and self-sufficient town was built around the mine to accommodate over 2500 people
- Deadly Sulphourous fumes
- "Stolen" light bulbs
- Great Depression & demise in 1935
- The fire of 1942



Anyox - Now

- Very remote with few visitors
- Anyox Hydro Electric wants refurbish the dam and start generating power –
 30 MW
- LNG aspirations
- Educational Travel Tours
 - Dam
 - Powerhouse Regional District Heritage site
 - Cemetery
 - Slag pile
 - Coke plant
 - General store



ROYAL **BC** MUSEUM

Courtesy of BC Archives collections - Call Number: A-00463
Web: www.bcarchives.gov.bc.ca Email: access@www.bcarchives.gov.bc.ca
(C) - Provided for Research Purposes Only - Other Use Requires Permission



Anyox Powerhouse before and after

Title: The powerhouse at Anyox.








ROYAL BC MUSEUM

Courtesy of BC Archives collections - Call Number: G-06572

Web: www.bcarchives.gov.bc.ca Email: access@www.bcarchives.gov.bc.ca (C) - Provided for Research Purposes Only - Other Use Requires Permission



Anyox Coke Plant before and after

Title: Coke Plant, Granby Consolidated 9



Anyox



Courtesy of BC Archives collections - Call Number: D-01311
Web: www.bcarchives.gov.bc.ca Email: access@www.bcarchives.gov.bc.ca
(C) - Provided for Research Purposes Only - Other Use Requires Permission



Title: Anyox



A 61.61.7

Courtesy of BC Archives collections - Call Number: D-09603

Web: www.bcarchives.gov.bc.ca Email: access@www.bcarchives.gov.bc.ca (C) - Provided for Research Purposes Only - Other Use Requires Permission



Title: 600 Tons of Copper, Granby Consolidated Smelting ...

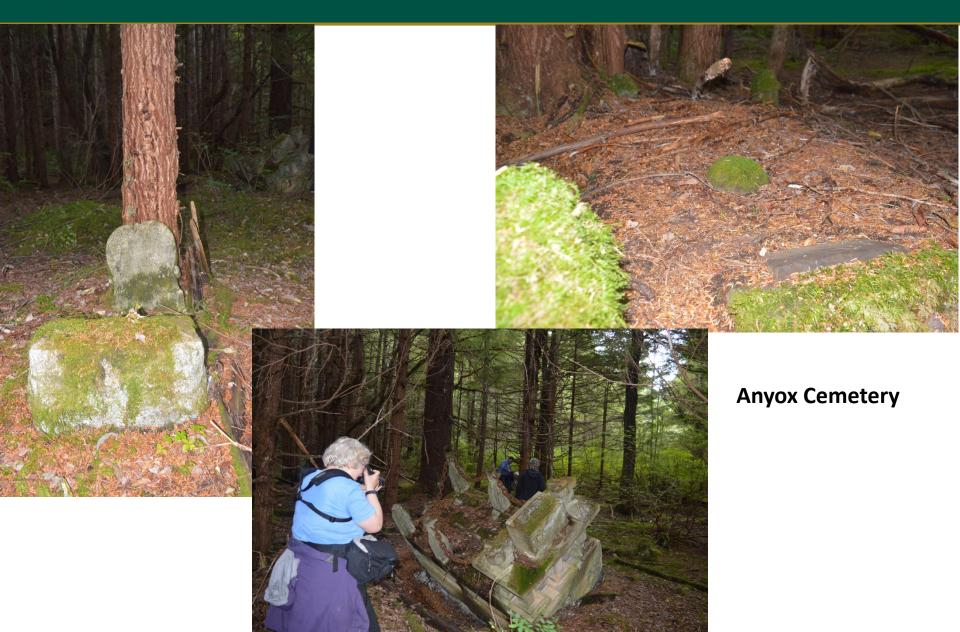














Kitsault

- Modern day ghost town
- Two operating phases
 - 1968-72 500 residents Silver City
 - 1981-82 1200 residents
- 2004 bought by Indian-American businessman Krishnan Suthanthiran for \$5.7 million
- Amenities
 - Rec centre gymnasium, fitness centre
 - Apartments 210 units, 92 houses
 - Swimming Pool, hot tub
 - Library
 - Movie theatre
 - Shopping centre
 - Pub
 - Curling Rink
 - Racquet ball courts
 - Hospital



Kitsault Now


- Very exclusive
- Maintained
- Avanti molybdenum mine
- LNG export terminal
- Research centre
- Wellness Centre and retreats
- Documentary
- Krishnan Suthanthiran
 - President, Proud American Party <u>www.proudamerican.net</u>
 - President and founder of the Best Medical group of companies http://www.teambest.com/

























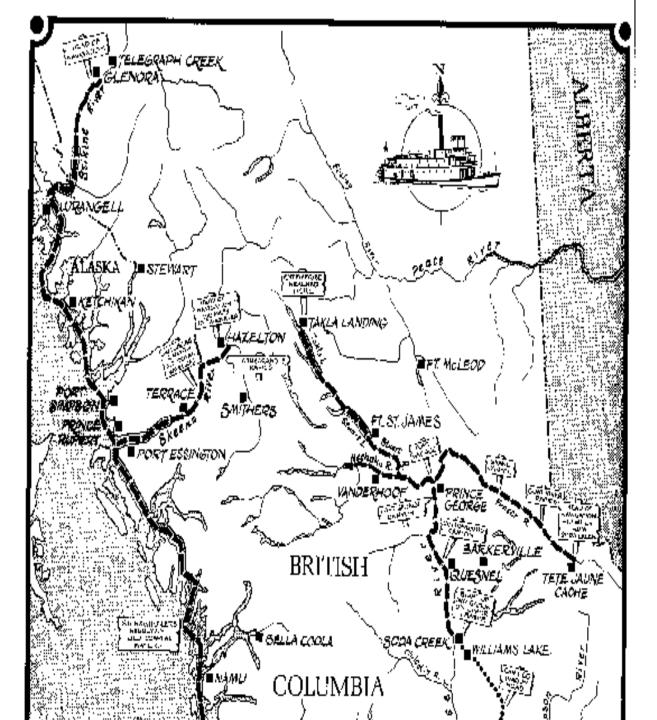




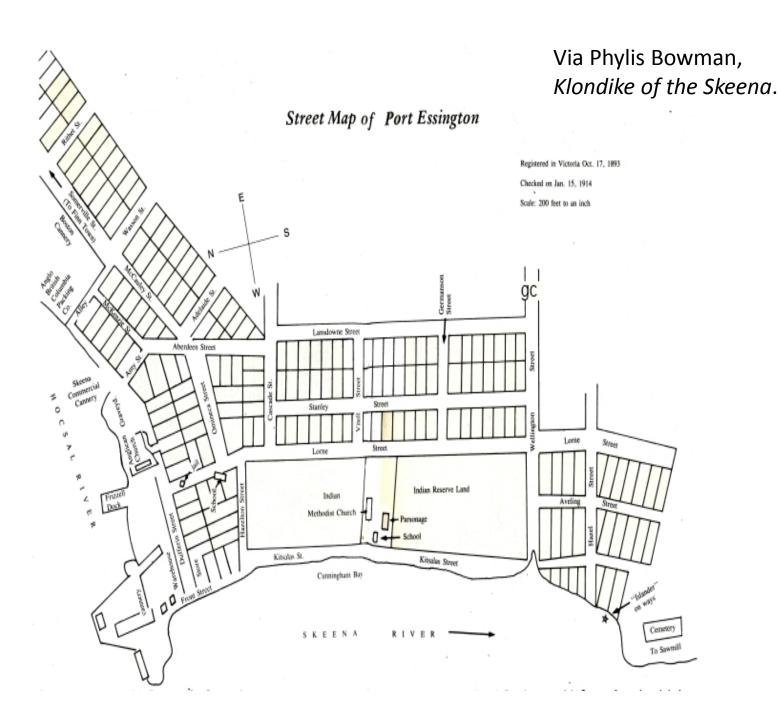





Robert Cunningham. BC Ghost Towns. http://itsmysite.com/cgibin/itsmy/go.exe?page=1&domain=1&webdir=bchistory.




Via Art
Downs,
Paddlewhe
elers on
the
Frontier.





'Indian Reservat ion,' Port Essingto n, 1909. United Church of Canada Archives , From Mission to Partners hip Collectio n, 93.049 item #384 N.




Port Essington; Cunningham's Store in Left Foreground, 189-. Photographed by Hannah or Richard Maynard. BC Archives A-04170.






'Shops along Shore at
Port Essington, BC.'
Note on back reads 'R.
Cunningham & Sons Probably Port
Essington,' and 'NW
coast canoe.' Historical
North Coast
Photograph Album,
Northern BC Archives &
Special Collections
2006.45.11.



Port Essington, Skeena River, 1888. UBC Special Collections BC124.



Steamer "Port Simpson" at Port Essington. 190-. BC Archives B-01266.



Title: Students at the Port Essington Day School.

189-. BC Archives B-05843.



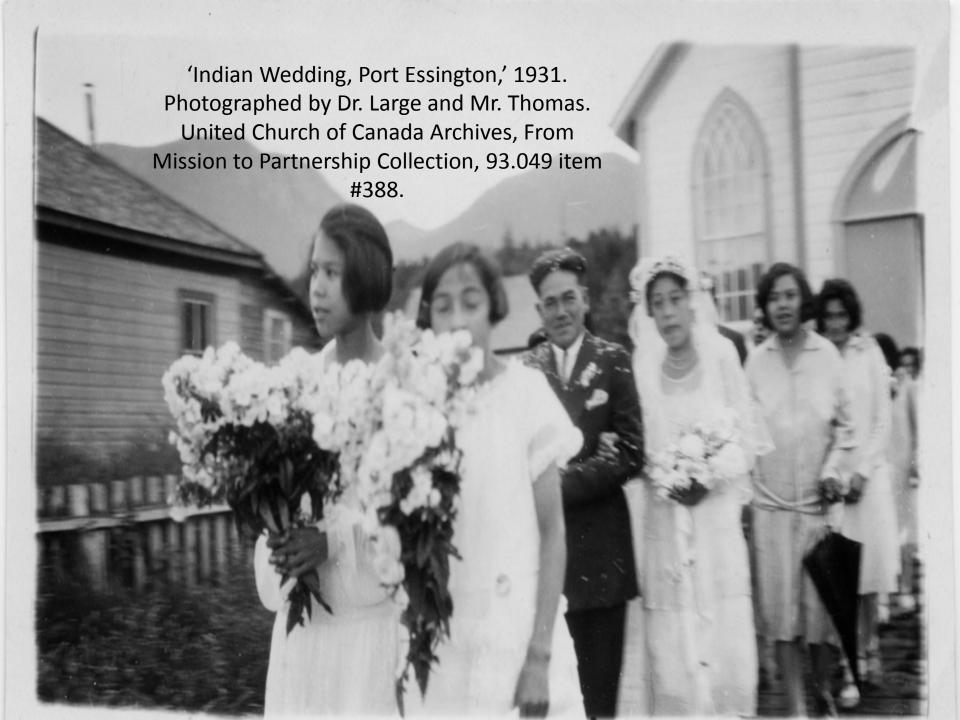
Courtesy of BC Archives collections - Call Number: A-06191

Web: www.bcarchives.gov.bc.ca Email: access@www.bcarchives.gov.bc.ca

(C) - Provided for Research Purposes Only - Other Use Requires Permission



Title: Indian Revival Meeting at Port Essington. 1897





A street in Port Essington, circa 1899 or 1900. Photographed by Major James Skitt Matthews. City of Vancouver Archives AM54-S4.



'Indian
Cemetery,' Port
Essington, 1909.
United Church
of Canada
Archives, From
Mission to
Partnership
Collection,
93.049 item
#385.




Drying the nets, Port Essington, between 1905 and 1909. Photographed by Dr. R. W. Large. United Church of Canada Archives, From Mission to Partnership Collection, 93.049 item #2779 N.

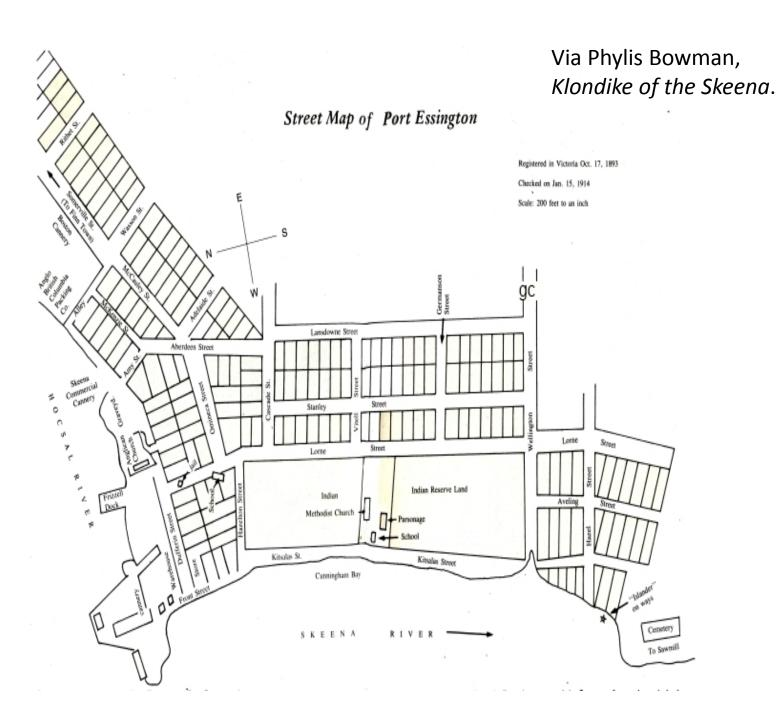
Note on back of photograph: '... The canning industry is carried on extensively here. Indians, Chinamen, and Japanese are principally employed in the work. The Indians come here from the Skeena River, Queen Charlotte Islands, Kitamaat, and Pt. Simpson to work during the summer. Numerous hotels however prove a great and sad disadvantage often robbing them not only of their hard earned money, by their manhood also. Rev. Mr. Freeman, Meth. Missionary there school, church and hospital.'



'Joseph Restaurant,' Port Essington. No date. BC Archives F-07637.




Port Essington Cannery Workers Quarters, circa 1914. BC Archives E-01331.






Port Essington, circa 1926. Photographed by Major James Skitt Matthews. City of Vancouver Archives AM54-S4.



Port Essington Street Scene, 1909. United Church of Canada Archives, From Mission to Partnership Collection, 93.049 item #383.




Port Essington; Frizzell's Wharf and the Skeena Commercial Cannery, circa 1915. BC Archives E-01326.

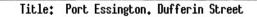


'Port Essington Indian Village,' circa 1915. BC Archives E-01337.

Courtesy of BC Archives collections - Call Number: E-01329 ROYAL BC MUSEUM

Web: www.bcarchives.gov.bc.ca Email: access@www.bcarchives.gov.bc.ca





Dufferin Street, Port Essington, 192-.



Dufferin Street, Port Essington, circa 1903. BC Archives E-01330.




'View of Port Essington, BC from Bridge,' circa 1873-1920. The Archdeacon W. H. Collison fonds, Northern **BC Archives & Special** Collections 2009.7.1.066. Note on back reads: "The staff at the summer Hospital at Port Essington to accommodate the native fishermen & families also other people on the Skeena. Centre row: Miss Clark, myself & Miss Hall. Front row: our cook Salamoe & helper on the boat. Top L. : Summer doctor Dr. Ashley Armstrong, caretaker Mr. Brown, laundry man".




Interior of Port Essington grocery store, 1907. Sign above table reads 'Morrow & Frizzell.' North Coast & Central BC Postcard Collection, Northern BC Archives & Special Collections 2011.3.1.7.



Skeena Commercial Cannery at Port Essington, 191-. BC Archives C-04940.







Dorreen

Past & Present

prepared by

Ken Newman

for

UNBC, Terrace Campus

Presentation

Ghost Towns of the Northwest, Past & Present

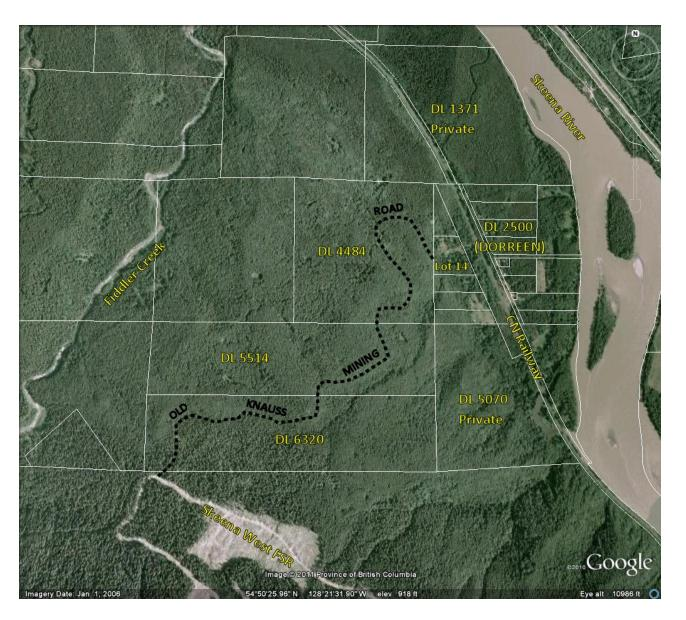
October 28, 2015



Dorreen, B.C.



Dorreen Access



Access into Dorreen along old mining road



Section of mining road from Fiddler FSR used by ATV & 4x4 which connects to newer road leading to CNR tracks northeast of Dorreen.



Section of original mining road branching off road used by ATV & 4x4 leads to Lots 11 & 12 at Dorreen

Dorreen is DL 2500



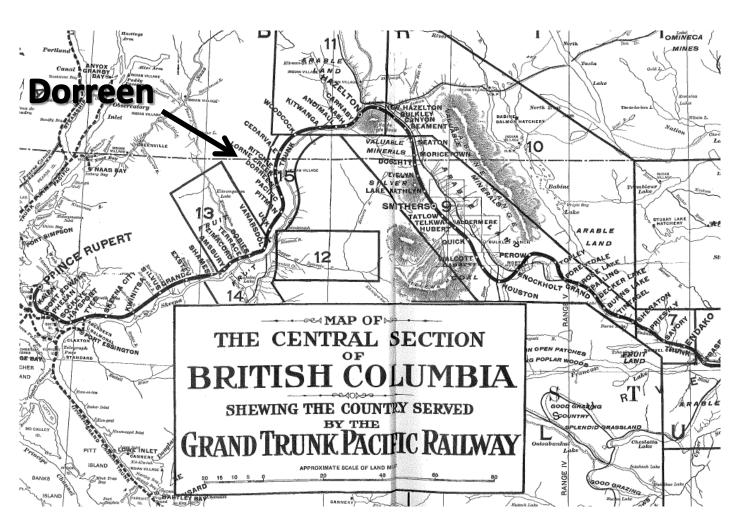
Key Individuals

Ernest J. Dorreen

- New Zealander
- A engineer working for the GTP
- GTP construction in Skeena Valley 1908-1914
- GTP Construction Camp located at Dorreen
- 1911 Census identifies E.J. Dorreen on the Skeena at a placed called Dorreen's construction camp.
- Newspaper clippings dated June 14, 1914 have Dorreen leaving Prince Rupert by steamship for Vancouver.



1911 Promotional Map of the GTP in Central BC by Poole Brothers of Chicago



Charles E. Carpenter

- Founder of Dorreen
- Carpenter came to the region as a gold prospector
- Pre-empted District Lot 2500 in 1911 and subdivided it into 15 lots shortly after. Plan register in 1913.
- Carpenter homestead on Lot 10 of DL 2500
- Sold first lot to Thomas McCubbin Lot 3
- In addition to farming he cut cedar poles for sale
- Died in early 1930s
- Carpenter Creek 10 km south of Dorreen

Dorreen is DL 2500

List of purchases in order of purchase staring in 1924.

Lot 9 – E. Hogan

Lot 11 – W. Horwill

Lot 12 – J. Loen

Lot 14 – C. Olson

Lot 4 – A.R. Leake

Lot 1 – T. Scully

Lot 5 – J. Carpenter

Lot 6 – T. Hennessey

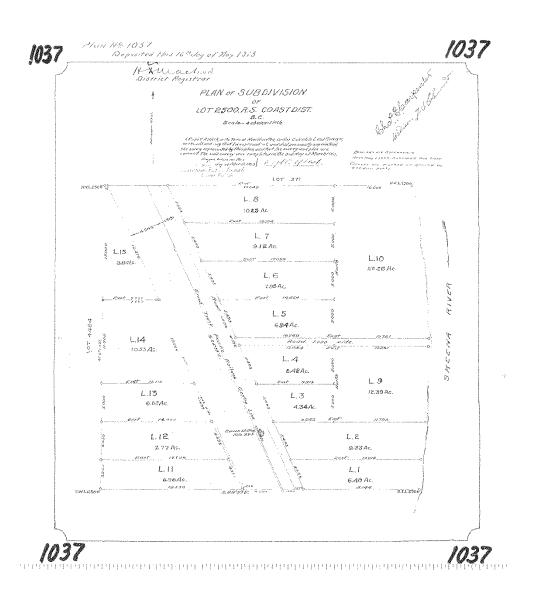
Lot 7 – H. White

Lot 8 – O. Lundeen

Lot 15 – O. Hanson

Lot 13 – unknown

Source : D. Horwill notes of Dorreen



Thomas McCubbin

- Store owner at Pacific
- First to buy land in Dorreen Lot 3
- Built the Dorreen Store in 1920s
- Owned the store until 1935 or 1936



Photos courtesy of website "The McCubbins"



McCubbin's
Store at Pacific

Lewis Knauss

- Prospector
- Came to Dorreen in 1911
- Staked Fiddler Group claim in 1912 on northeast slope of Knauss Mtn.
- Developed claim in 1914 and built road from Dorreen to mine.
- His mine eventually bought out and operate sporadically until the early 1950s.

Knauss Mtn as viewed from Dorreen Store with modern day train station in foreground

William and Florence Horwill

- Arrived in Dorreen in 1924 to manage Dorreen
 Store for Thomas McCubbin
- Bought Lot 11 from Charles Carpenter in 1924
- William farmed and had greenhouses selling produce to Hazelton, Terrace and Prince Rupert.
- Florence operated the store and post office
- William was also the Justice of the Peace and sub-mining recorder.
- Bought store from McCubbin in 1935 (or 1936)
- Operated store until his death in 1958
- Florence sold store in 1960 to Ray Ord of Smithers





Denis Horwill Photos

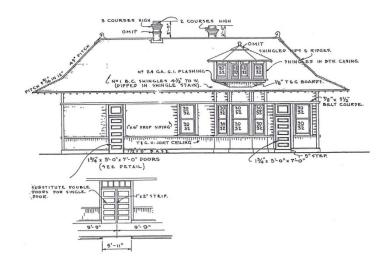
Dorreen the Railway Community

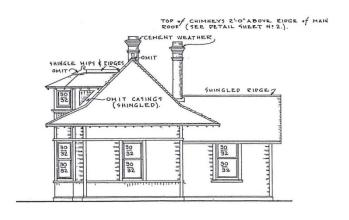
- Grand Trunk Pacific built a station at Dorreen in 1913
- Station existed until early 1970s
- Many of the residence were employed by the railway
- Only transportation in the Valley until highway built



Dorreen Station 1940s







GTP Design 'A' Station Plans


Dorreen the Farming Community

- Many early residence farmed commercially and for subsistence
- Good growing soils along the river
- Still see some fruit trees remaining
- Shipped fruit, vegetables and bedding plants by train to neighbouring communities,
- The Horwills had a large 24' x 100' greenhouse



Strawberry Field in Dorreen
Canadian Archives Photo PA-011222

Dorreen Aerial Photo 1947



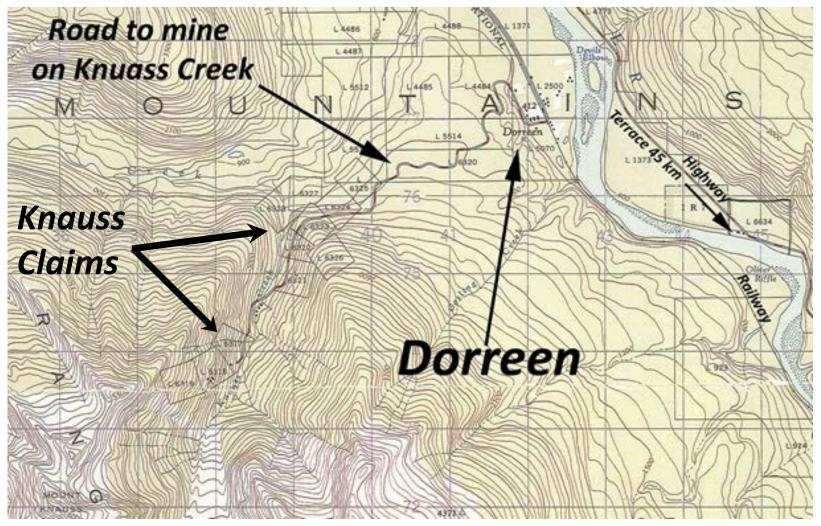
1947 BC Gov't Air Photo

Dorreen the Mining Town

Mining

- Placer gold at Lorne Creek
- Knauss Fiddler Mine
 - L. Knauss 1912-1916 built a road to the mine
 - 1923 80 tons of ore shipped by JF Duthie
 - 1926 JW Tredway built aerial tram line shipped 100 tons of ore
 - 1926-1949 mine not operating
 - 1949 Dorreen Mines Ltd buys property rebuild road, build mill and 2800 ft aerial tram across Knauss Creek
 - 1949-1953 Dorreen Boom years
 - Mine closed in 1953
- Other mining/prospecting across the Skeena
- Many working in area mining lived in Dorreen

Knauss – Fiddler Mining Claims



Dorreen General Store

- Located on a approx. 1 acre parcel subdivided from Lot 2 (3?)
- Built in around 1920 by Thomas McCubbin of Pacific
- Was the centre of town across the road from the GTP Stn.
- Was like the local government agents office. Post Office and sub-mining records office and Justice of the Peace
- Operated until about 1960.



Dorreen Store during 1936 flood
D. Horwill Photo



Dorreen School

- First School maybe as early at 1916-18
- School built in 1922 by Charles
 Carpenter near where the store was.
- 1930 new on room school built on 1 acre parcel of Lot 4 land donated by Carpenter.
- Records starting in mid-1920 show never more than 12 kids attended.
- School closed in 1953. Last teacher Mrs. Elaine Gregg



School in 1938



School in 2011

Dorreen the Tourist Destination

Dorreen Enterprises

- Own Lots 3 , 11, 12 and store (Lot A)
- A family from California bought the properties in the 1960s.
- Attempted to do a tourist resort / fishing lodge

Seven Sisters Ventures

- Art Bates and partners from California/Washington bought two large lots near Dorreen in the 1990s.
- Proposed a \$20 Million hut to hut hiking tourist operation in mountains on the west side of the Skeena.
- Grand plans included a lodge at Dorreen and an aerial tram across the Skeena.

Homes of Dorreen



Lot 6 Tom Hennessey's Cabin



Lot 10 C. Carpenter Home



Lot 9 Eugene Hogan's House



Lot 4 Charles Leake Home

Homes of Dorreen



Lot 11 Bruce Webb House



Lot 2 Bob McLean's House



DL 5070 Swedish cabin



Lot 14 Olson House

Dorreen Directories

DORREEN

a station on the G. T. P. Ry, 6 miles east of Pacific, on the Skeena River, and 125 miles east of Prince Rupert, at base of Fiddler Mountain. Population 20. Local resources: Mining, including promising prospects of gold and sulphite ore, carrying good values in silver, gold, etc. Agriculture has a promising outlook also.

Address mail Doreen, via Lorne Creek post office, distant 3 miles. Burns John mining Carpenter Charles farming and mining Deering John railway man Evans E J farming Fiddler Creek Gold Mining Co Henry Follie farming Kirby Patrick railway man Ludwig P G farming McCubbin & Haydon general store McDonald Roderick farming McNichol Peter mining Michael Arthur farming Prestly lineman Taylor Charles farming Vallee Cyril mining

Wrigley's BC Director 1918

DORREEN

a P.O. and flag sta. on C.N.R. and Skeena River, 4 m. west of Lorne Creek. In Skeens Prov. Elec. Dist. Pop. 40. Blaychuck J sectmn CNR Canadian Government-Postmaster-W E Horwill Telegraphs-W E Horwill opr Carpenter Chas E ranching Dorreen Mine W J Tredway mgr Dorreen School W E Horwill sec Frost J sect formn CNR (Ritchie) Hambly Geo ranching (Ritchie) Hibbard Miss H M sch tchr Hillyard Albt J farming Hogan Eugene miner Doreen Mine Horwill Wm E genl store and PM Johnson A farming Johnston A F miner (Ritchie) Jones J miner Lamb R A farming (Lorne Creek) Leake Chas H farming (Lorne Creek) Leake F carpenter Leake W A teleg opr (Lorne Creek) Loin John B & B formn CNR McDonald Hugh owner Walverly Group McDonald J H miner McNaughton A miner (Lorne Creek) Michiel Arthur F farming Olson C carpenter Patrick John sectmn CNR Poliano F sectmn CNR Rega H sectmn CNR Stoynoff J sect formn CNR Taylor Chas farming Tredway Mine Walverly Group H McDenald owner

Wrigley's BC Director 1932



Tom Hennessey (left) and Roy Scully in front of Tom's Cabin c. 1950

Photo courtesy of Howard Neighbor

Lorne Creek - before Dorreen

- Before the railway Lorne Creek was the place
- Gold discovered in 1884
- 180 miners working the creek in 1885
- Hydraulic mining into early 1900s, other smaller outfits into 1930s
- Small community continued for short time after



Leake Family Homestead & Post Office at Lorne Creek 1926

Photo courtesy of Jim Lamb

Lorne Creek



Dorreen and Lorne Creek used to be connected by a road with a bridge across Fiddler Creek.

Dorreen & Pacific



Pacific

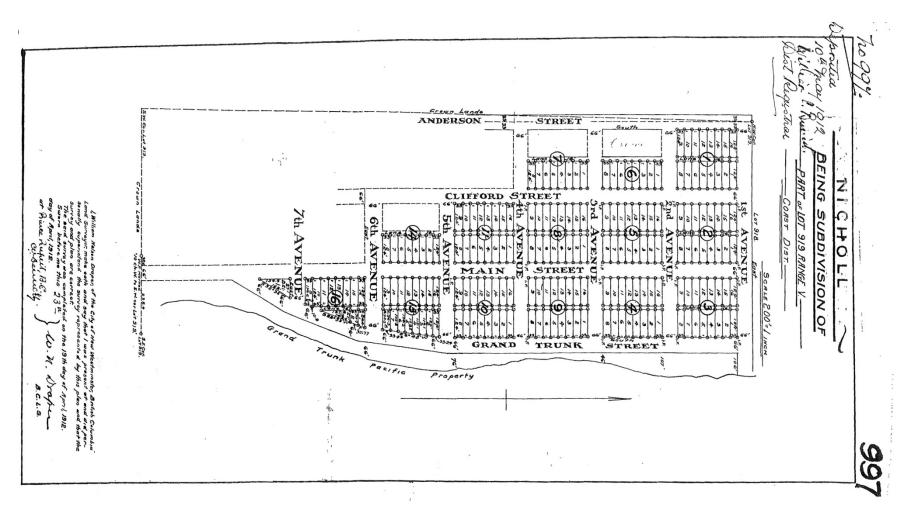
- Pre-empted by Jens Anderson in 1909 who sold land to the GTP
- Originally known as Nicholl before the GTP
- Located 10 km south of Dorreen
- First Divisional Point on GTP east of Prince Rupert
- Early on was bigger and more significant than Dorreen
- Roundhouse and wye yard
- Had store, school and hotel





Thomas McCubbin's General Store at Pacific Photo courtesy of website "The McCubbins"

Pacific (Nicholl) Town Plan Registered in 1912



GTP Nicholl-Pacific Station



GTP Design F Station built in 1913. Notice name plate says "Nicholl"

Photo courtesy of website "The McCubbins"

GTP Train stopped at Pacific in 1915.

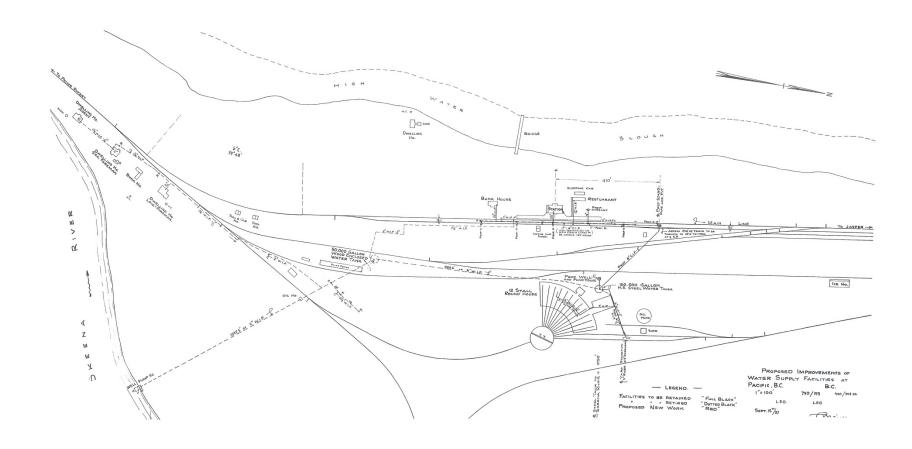
Notice name plate says "Pacific"

Canadian Archives Photo PA-011225

Original Station burnt down in 1930s




Pacific GTP Yard Plan - 1937




Pacific GTP Yard plan courtesy of Les Kozma

Pacific Aerial Photo 1947



1947 BC Gov't Air Photo

GTP Roundhouse at Pacific



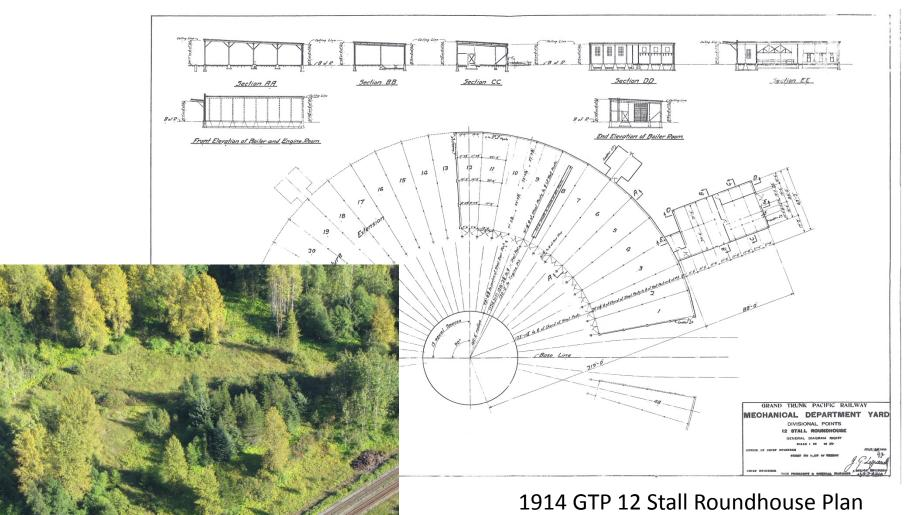
GTP Roundhouse at Pacific in 1921 (BC Archives Photo)

GTP train and roundhouse during 1936 flood (UNBC Archives Photo)



Roundhouse foundation, 2011

Pacific Roundhouse Plans



Courtesy Les Kozma

2013 Aerial View of Pacific Roundhouse site

Pacific of Old



Downtown Pacific Courtesy of "The McCubbins" website



View from rail tracks toward Pacific during 1936 flood Courtesy of "The McCubbins" website



Pacific second GTP Station Courtesy of "The McCubbins" website



Nichol Hotel Courtesy of H. McRae

Modern Day Pacific





