

CONNECT • UNDERSTAND • MOBILIZE

Research Supporting Regional Collaboration: The Case of the Columbia Basin RDI

October2012

Terri MacDonald, Ph.D Regional Innovation Chair in Rural Economic Development Selkirk College









The Regional Context



Establishing the Rural Development Institute



Research in Partnership



Lessons Learned from Year 1

The Kootenay Region



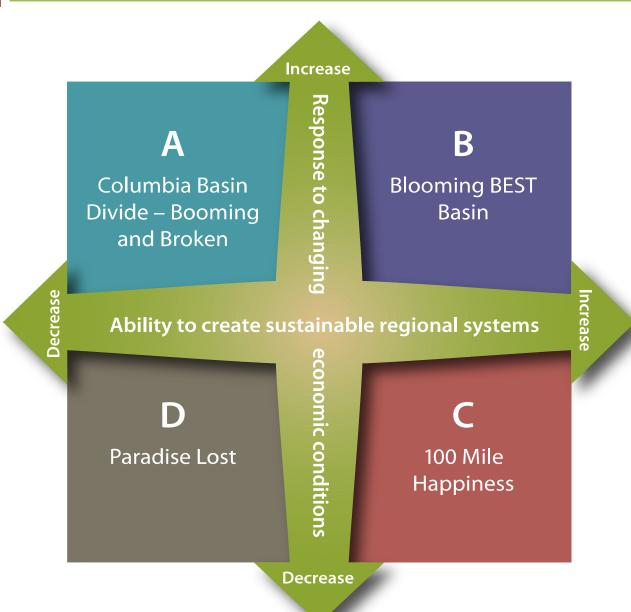
- 'Stabilized' population of approx. 170,000
- Resource-based economy
- Amenity rich
- 'Fracturing' geography

The Kootenay Context



- Need for sustainability trends analysis
- Communities with limited & varying capacity
- Community-based research overlaps and support needs
- Increase in regional collaboration but historic challenges remain
- No university in the region

Preferred Future Scenarios



Selkirk College

- Over 2,000 students
- 70 certificate, diploma and degree programs
- Oldest regional college in BC



Aviation • Contemporary Music & Technology • School of the
Arts • School of Environment & Geomatics • Golf Operations
& Ski Resort Management • Health & Human Services

Regional Innovation Chair in Rural Economic Development

- \$1.5 million in matching funds from within the West Kootenay-Boundary
- 21 BC Research Chairs (Health-7, Technology-2, Enviro-3, Social-5, Economic-4)
- One of only 2 RICs located at a college
- Extensive affordable housing research in first 5 years (\$10m over 3 years)

Selkirk College gratefully acknowledges the generous contributions and support of the following individuals and orgranizations:



The Columbia Basin Trust



- Provincial crown corporation to support region impacted by Columbia River Treaty
- Support economic, social and environmental well-being

- \$321m endowment \$276m for hydroelectric projects & \$45m for other projects
- \$20m annually to support well-being & self-sufficiency

Columbia Basin Rural Development Institute



- **Multi-year partnership** to support informed decision-making
- The only college-based, 'rural-placed' RDI in Canada
- **Regional** catchment area, well-positioned as a regional rural research incubator
- Understanding rural revitalization in sustainability terms
- **Regional approach**, addressing identified regional & sub-regional needs



RDI Goals



SUPPORTING INFOMED DECISION-MAKING THROUGH RELEVANT & TIMELY RESEARCH

PROMOTING INNOVATION & BEST PRACTICE TOOLS



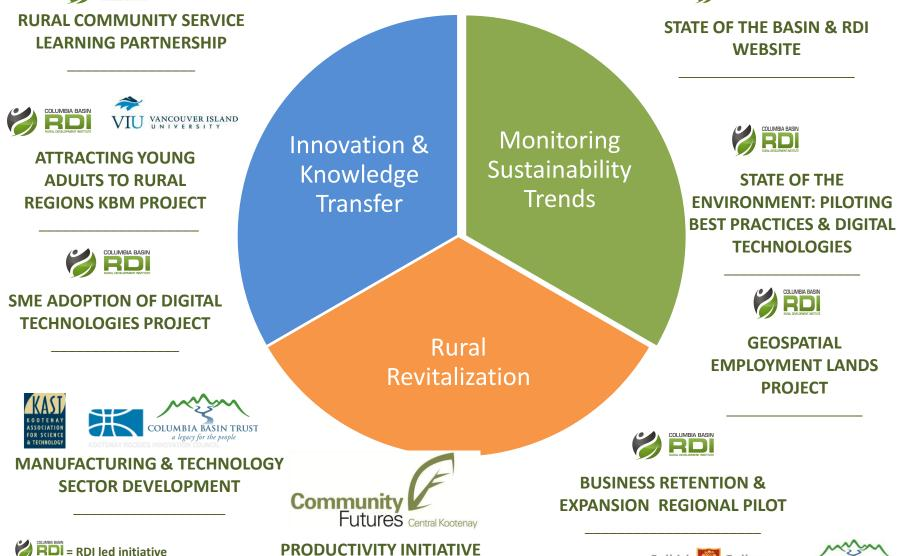


MOBILIZING KNOWLEDGE TO SUPPORT RURAL REVITALIZATION

Research Snap Shot

COLUMBIA BASIN









ENVIRONMENT COMMUNITY & BUILT & SOCIETY

State of the Basin: Transitioning to an Integrated Framework

\$

Ťŀ









Communities & Corridors for Analysis

Trail & Area (Fruitvale, Warfield, Montrose, RDKB Areas A &B)

Rossland

Castlegar & RDCK Areas I & J

Nelson & RDCK Areas E & F

Kaslo & RDCK Area D

Salmo & RDCK Area G

Slocan Valley (Slocan, Silverton, New Denver, RDCK Area H)

Nakusp and RDCK Area K

West Kootenay Corridor

Grand Forks	
Greenwood	
Midway	
RDKB Area C	
RDKB Area D	
RDKB Area E	
Boundary Corridor	

Creston & RDCK Area A, B & C

Kimberley & RDEK Area E

Cranbrook & RDEK Area B & C, Indian Reserves

South East Kootenay Corridor

Fernie & RDEK Area A

Elkford

Sparwood

Elk Valley Corridor

Canal Flats

Invermere

Radium Hot Springs

RDEK Area F

RDEK Area G

Golden & RDCS Area A

Columbia Valley Corridor

Valemount

Revelstoke & RDCS Area B

State of the Basin: Approach



\$

Ħ1;

- Integrated 'well-being' & 'sustainable development' framework
- Prioritize analysis of **interrelationship** between 'dimensions'
- Inclusion of objective and subjective measures
- Online tool with geospatial mapping and ongoing trends analyses


State of the Basin: Approach

• Search and compare indicators by community and corridor

\$

Ť١;

- **Mixed method**, quantitative and qualitative methodologies
- Focus on indicators that can inform decision-making
- Long term focus on communitybased research & direct support





RSS C Q+ Google http://www.CBRDI.CA/ < ⊳ + Apple Yahoo! YouTube Google Maps Wikipedia News (527) v Popular v 60 1 **COLUMBIA BASIN** RUBAL DEVELOPMENT INSTITUTE About Us -Communities -Research Areas -State of the Basin Resources Contact Us Search this website ... SEARCH UNDERSTAND





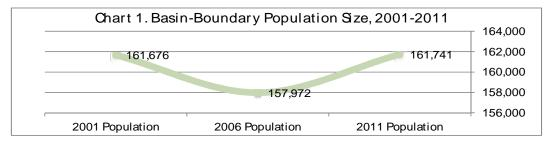
INNOVATORS



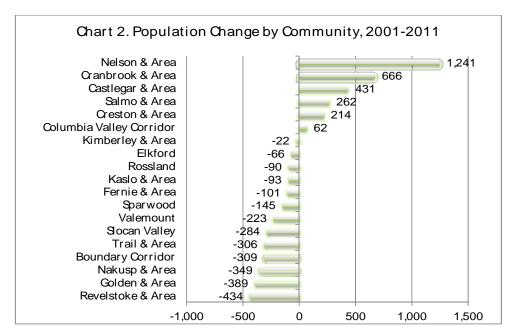
C

The Last 10 Years: Growth Corridors Stabilize Population in the Basin Boundary

As highlighted in Chart 1, data from Census 2011 reveals the population of the Columbia Basin Boundary Region¹ has returned to 2001 levels, rebounding from a decline in population of 3,704 as reported in the 2006 census.



As Chart 2 reveals, the communities that experienced the highest levels growth over the last 10 years were Nelson, Cranbrook, Castlegar, Salmo and Creston. The highest levels of population dedine over the last 10 years occurred mainly in the northern part of the region, including Revelstoke, Colden, Nakusp and Valemount. The larger communities in the Kootenay Boundary Region District also experienced dedine, including the Greater Trail Area, Rossland, and Grand Forks (in the Boundary Corridor). Nakusp and the Socan Valley has also experienced significant dedine over the last 10 years.



Resources Contact Us

Search this website ...

CONTROL PANEL

SEARCH

You are here: Home / Resources

RESO	RESOURCE DATABASE		Use the following selections to filter the displayed resources.	
FILE	Warfield Community Facts - Local indicators of economic activity tell us about the vitality of a community, as well as the specifics of certain activity. The Community Facts of	 Pillars Economic Social Cultural Environmental Communities 		
FILE	Valemount Community Facts - Local indicators of economic activity tell us about the vitality of a community, as well as the specifics of certain activity. The Community Facts of			
FILE	Trail Community Facts - Local indicators of economic activity tell us about the vitality of a community, as well as the specifics of certain activity. The Community Facts of	Boundary CountryNakuspCastlegarNelsonColumbia ValleyOut of RegionCranbrookRegionalCreston ValleyRevelstokeElkfordRosslandFernieSalmoGoldenSlocan Valley		
FILE	<u>Sparwood Community Facts</u> - Local indicators of economic activity tell us about the vitality of a community, as well as the specifics of certain activity. The Community Facts of			
FILE	Slocan Community Facts - Local indicators of economic activity tell us about the vitality of a community, as well as the specifics of certain activity. The Community Facts of	Greater Trail Sparwood Kaslo Kimberley Resource Types		
FILE	Silverton Community Facts - Local indicators of economic activity tell us about the vitality of a community, as well as the specifics of certain activity. The Community Facts of	Document / File		
FILE	Salmo Community Facts - Local indicators of economic activity tell us about the vitality of a community, as well as the specifics of certain activity. The Community Facts of	Filter Resources		





LEGEND

- S Economic Indicators
- th Social Indicators
- Section Cultural Indicators
- Environmental Indicators

STATE OF THE BASIN

A tool to identify, monitor and report on information relating to economic, social, cultural, environmental and other community related aspects as they relate to well-being within the region.

STATE OF THE BASIN POLL

What is the best question to ask in the poll?

- One about trees
- One about commerce
- O None of the above





LEGEND

- S Economic Indicators
- th Social Indicators
- Cultural Indicators
- Environmental Indicators

STATE OF THE BASIN

A tool to identify, monitor and report on information relating to economic, social, cultural, environmental and other community related aspects as they relate to well-being within the region.

STATE OF THE BASIN POLL

What is the best question to ask in the poll?





?

Economic + Workforce + Demographics + Compare Communities



Lorem ipsum dolor sit amet, consectetur adipiscing elit. Fusce magna ante.



Lorem ipsum dolor sit amet, consectetur adipiscing elit. Fusce magna ante.

* \$ * Mi

LEGEND

- S Economic Indicators
- th Social Indicators
- 📽 🛛 Cultural Indicators
- Environmental Indicators

STATE OF THE BASIN

A tool to identify, monitor and report on information relating to economic, social, cultural, environmental and other community related aspects as they relate to well-being within the region.

STATE OF THE BASIN POLL

What is the best question to ask in the poll?





State of the Environment: Piloting Best Practices & Digital Technologies

- Explore the landscape of enviro & sustainability research & planning
- Expand existing SoTB enviro indicators
- Develop web-based geospatial portal
- Build capacity of stakeholders to support data collection efforts & link research planning & implementation



Geospatial Employment Lands Project



\$

Ť١;

Purpose is to better understand the supply, demand and use of employment lands in the region

- Compiling all available GIS data & identifying gaps
- Providing an integrated geospatial / economic development analysis
- Hosting series of forums to discuss findings and link research to planning
- Creating a sustainable, web-based geospatial portal with site selection query functionality
- Create a land use & infrastructure framework to support future local and regional planning

Business Retention & Expansion Rural Pilot Project

- Best practice research & development of regional model
- Formation of a regional support network
- Pilot in 8 communities and build capacity through tools & training
- Conduct local, sub-regional and regional analysis & support related follow up and planning



Selkirk-SME Adoption of Digital Technologies Pilot Project



Link college expertise to SMEs in an effort to accelerate ADT

- Better understand SME needs and college capacity to address these needs
- Deliver ADT training through a series of workshops, short courses and online GIS courses
- Provide advisory and direct support to SMEs

Attracting & Retaining Young Adults to Rural Regions KBM Project

- Identify & consolidate different forms of knowledge on young adult A&R
- Engage & profile young adult perspectives
- Identify & profile 'best practice' policies & programs
- Host a national conference to share perspectives & best practices



Rural Community Service Learning Partnership



- Build the capacity of post-secondary institutions to support rural CSL
- Provide opportunities for students to engage in rural CSL
- Support regional rural development through rural CSL
- Develop a rural CSL partnership model that is replicable and sustainable

Challenges & Solutions from Year 1 of the RDI

Institutional constraints & limited capacity

 \rightarrow projects to advance institutional culture

Perceived competing interests

 \rightarrow build trust 'by doing' on 'common ground'

• Fracturing geography

 \rightarrow strategic outreach, video conferencing

• Limited awareness & managing expectations

→ communications plan, strategic outreach
 & build capacity 'by doing'

Challenges & Solutions from Year 1 of the RDI

• Single funding source

 \rightarrow diversify, strategically leverage funds

- Varying levels of rural community capacity
 → context-driven models & direct support
- Rapidly growing research institute
 → build foundation based on year 1 needs
- Integrating efforts of leading partners

 \rightarrow governance & advisory groups to co-create

The RDI Moving Forward... What is Needed?

- Creating the Research Hub at <u>www.cbrdi.ca</u>
- Growing Rural Researchers & Supporting Community-Based Research
- Informing & Supporting Regional Collaboration
- Brokering research partnerships with the colleges, universities & industry
- Growing the Institute and further leveraging funding

Critical Ingredients

- Purposeful & ongoing community engagement
- Responsiveness & answering 'so what' questions
- RDI to take a leadership role, colleges and CBT to do the same
- Manage expectations & effectively communicate impact
- Flexibility to 'get things done' is key & focus on assets
- Leverage funding & focus on building capacity

Help Inform RDI Moving Forward

- Are we on the right track? Do the RDI research priorities resonate?
- Inform SoTB analysis feedback on analytic corridors & framework
- **Regional Online Research Library** out of region resources
- Contact us <u>cbrdi@selkirk.ca</u> Visit us: <u>www.cbrdi.ca</u>
- Join us sign up for our quarterly e-newsletter via website



CONNECT • UNDERSTAND • MOBILIZE

Research Supporting Regional Collaboration: The Case of the Columbia Basin RDI

October 12, 2012

Terri MacDonald, Ph.D Regional Innovation Chair in Rural Economic Development Selkirk College



